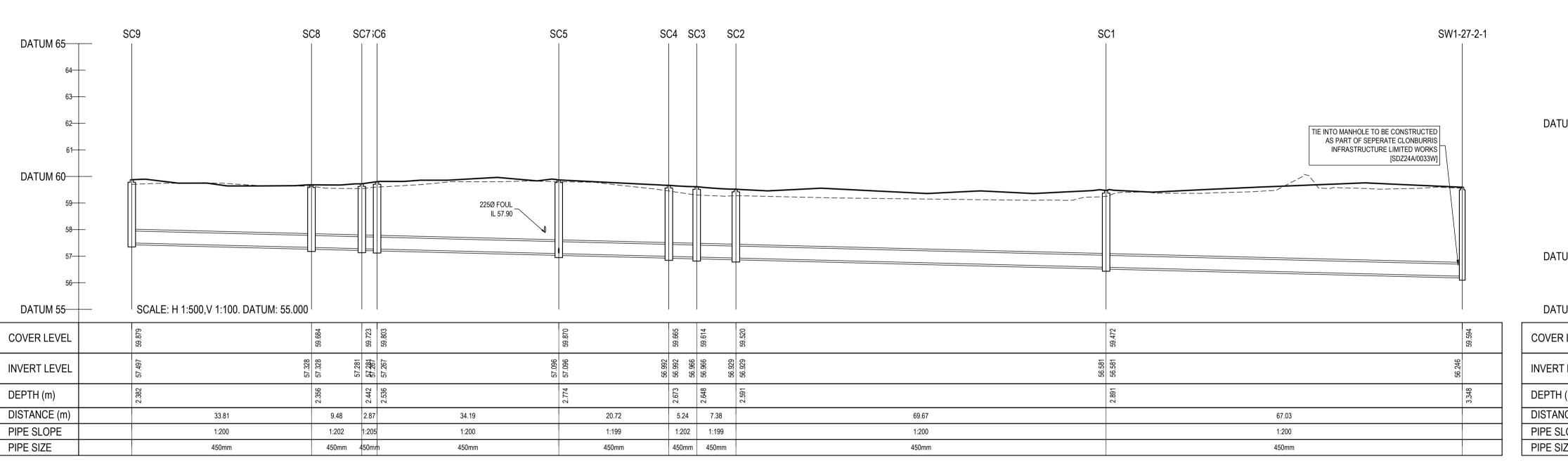
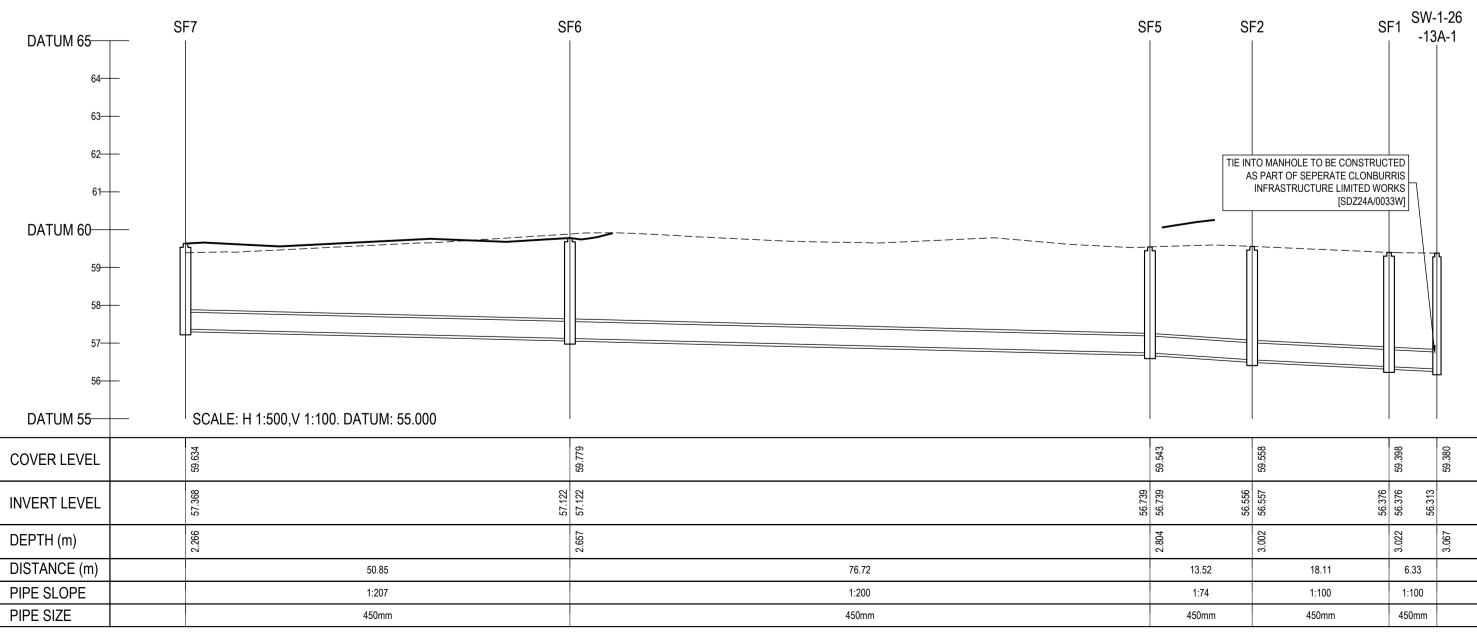

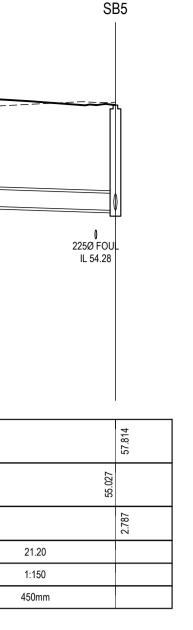
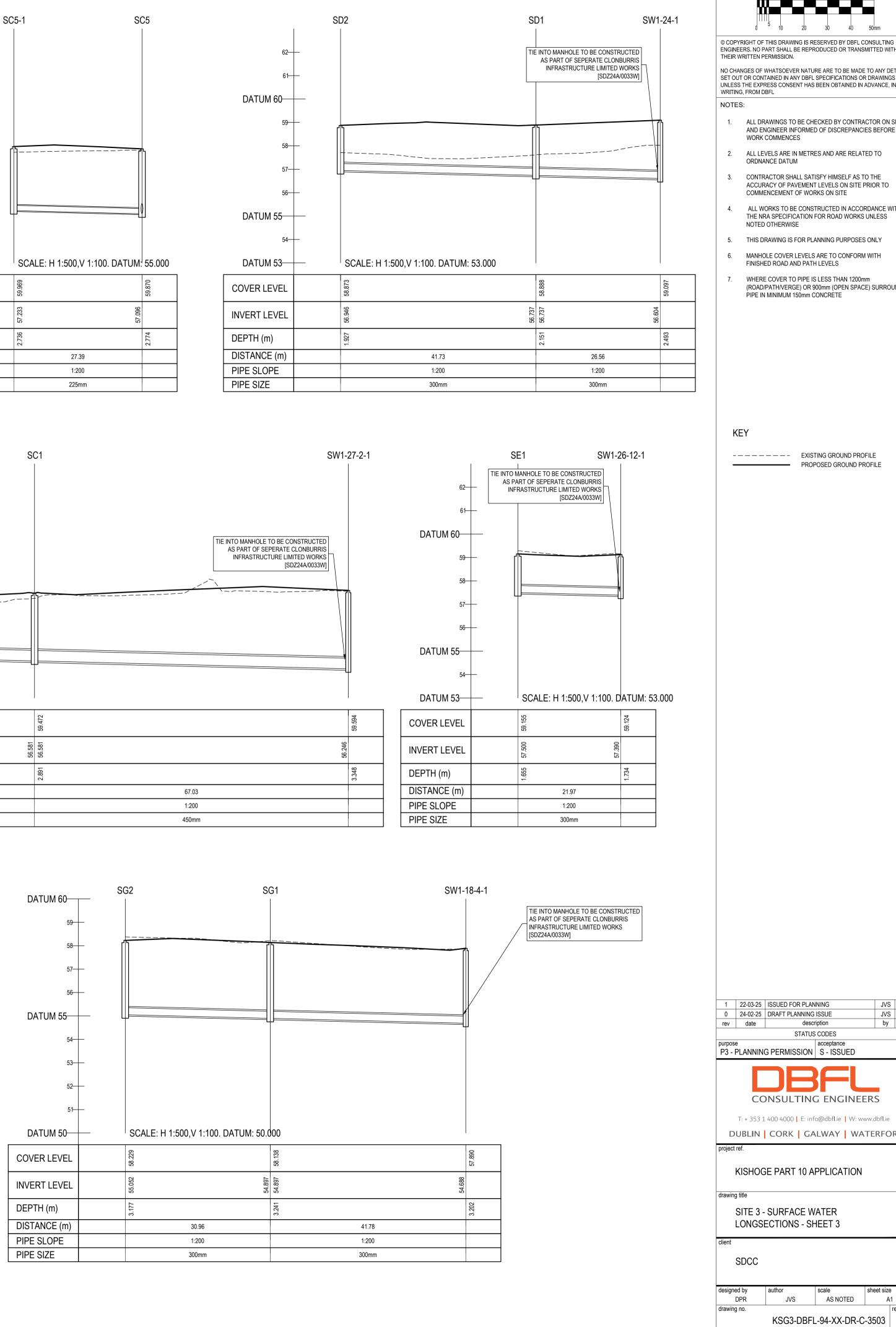
DATUM 60	SB5-6	SB5-5	SB5-4 SE	35-3 SE	35-235-1
59					
58	-I'G				<u>⊣</u> +] –[+] – – – –
57					
56					
DATUM 55	_				
54					
53					
52					
51					
DATUM 50	- SCALE: H 1:500,V 1:100. DATUM: 50.000				
COVER LEVEL	57.847	58.106	58.108	58.119	58.080
INVERT LEVEL	55.886	55.524 55.524	55.319 55.319 55.376	55.256 55.189	55.168 55.168
DEPTH (m)	1.961	2.582	2.789	2.863	2.891 2.870
DISTANCE (m)	54.27	30.81	9.50	10.10	3.08
PIPE SLOPE	1:150	1:150	1:151	1:151	1:147
PIPE SIZE	300mm	300mm	300mm	450mm	450mm











ON ORIGINAL